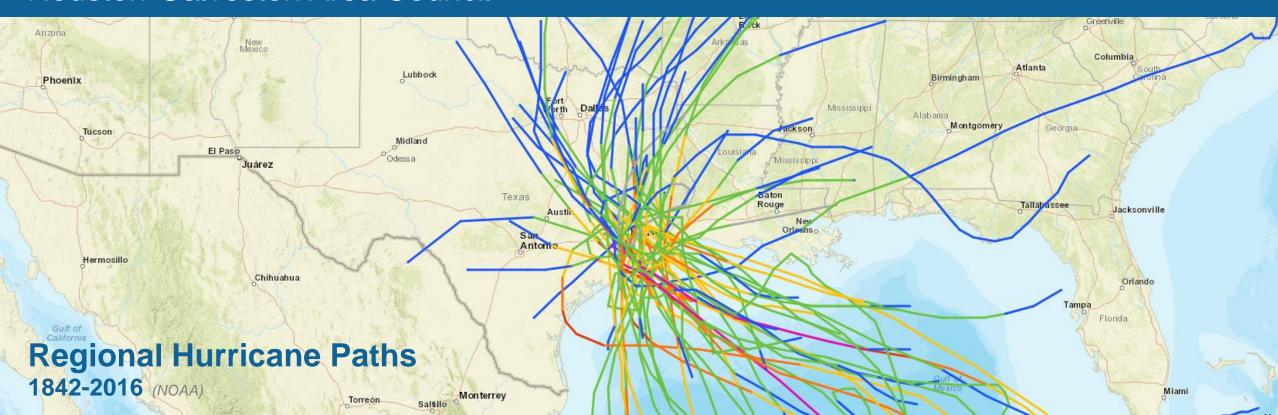
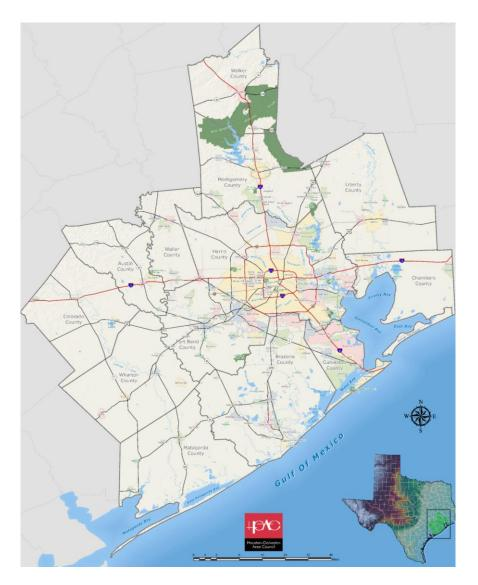
Life on the Edge: Coastal Hazard Mitigation at the Regional Scale

Jeff Taebel, FAICP
Director, Community and Environmental Planning
Houston-Galveston Area Council

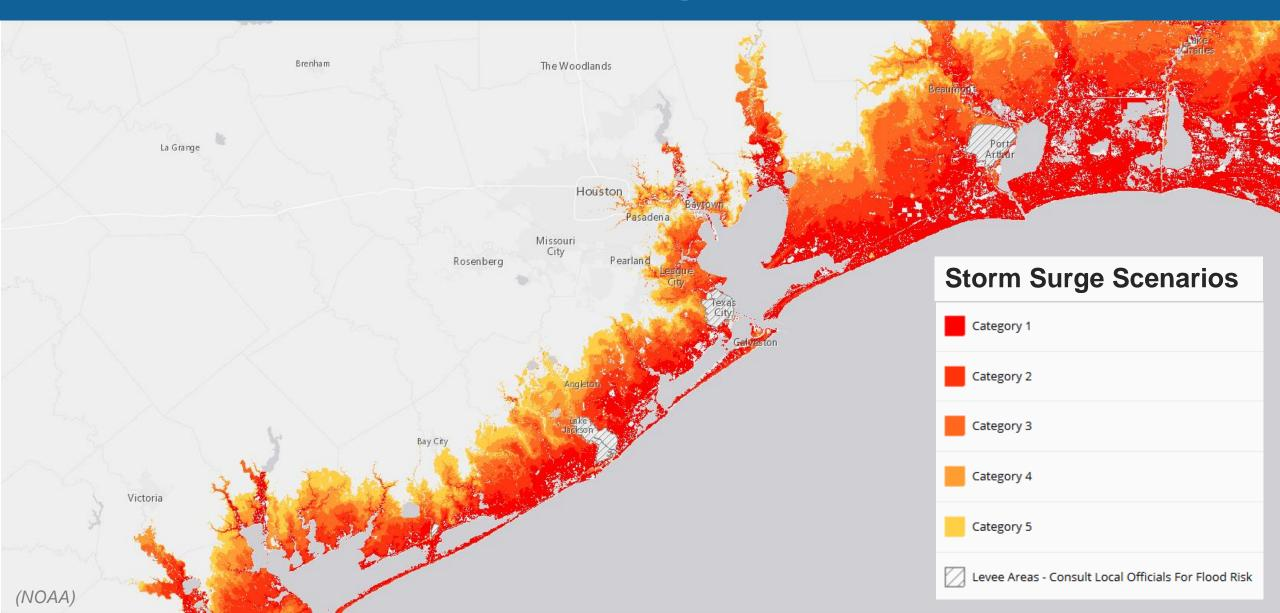


H-GAC Overview

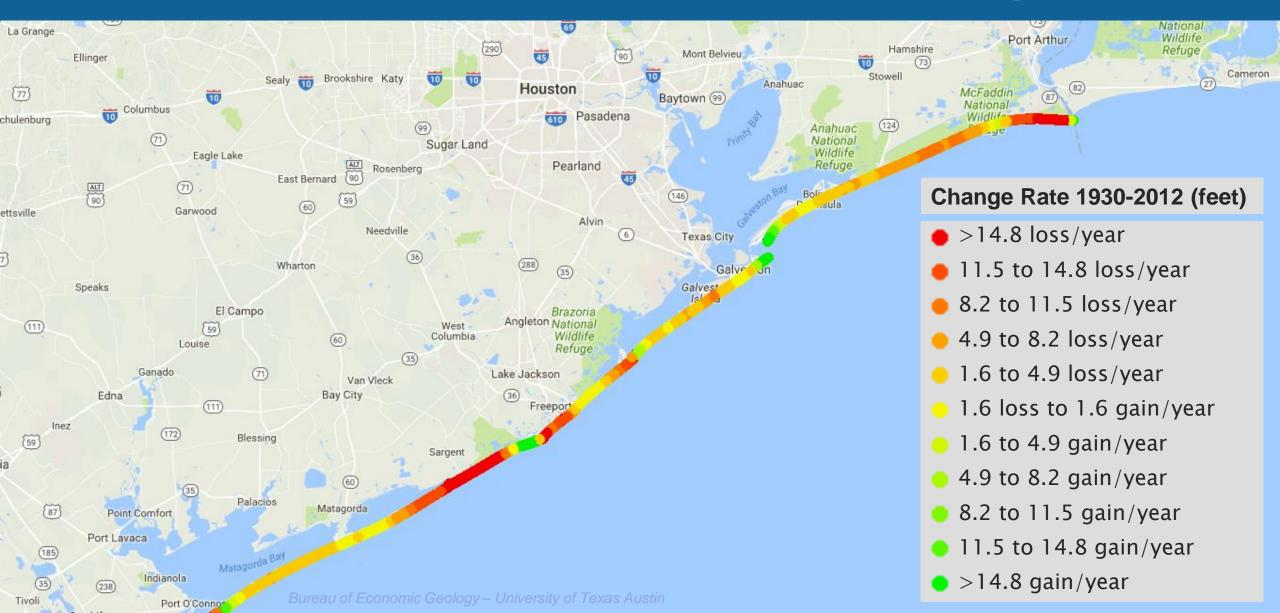


- Voluntary association of governments
- 13 Counties, 134 Cities
- Population 6.9 million
- 12,312 square miles
- 1,927 miles of shoreline

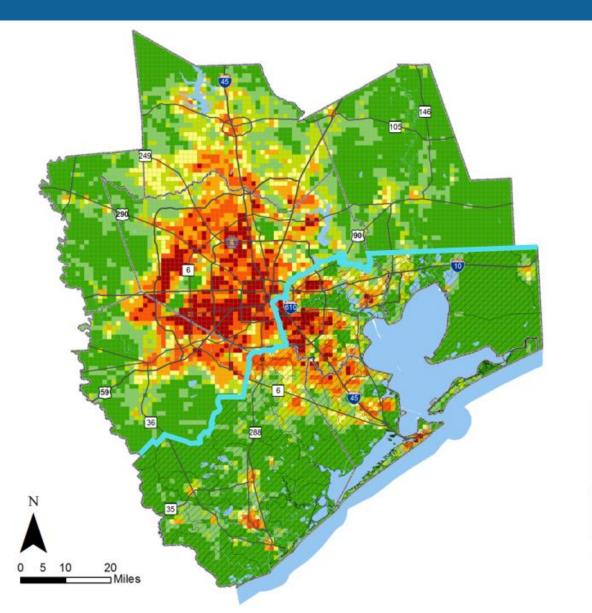
Gulf Coast Storm Surge Scenarios



Coastal Erosion Shoreline Change



2016 Population



Legend

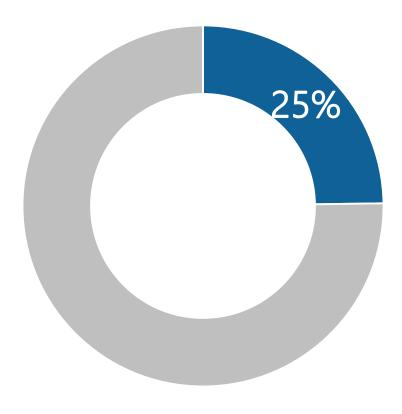
2016 Population

51 - 200 201 - 500 501 - 1,000 1,001 - 2,500

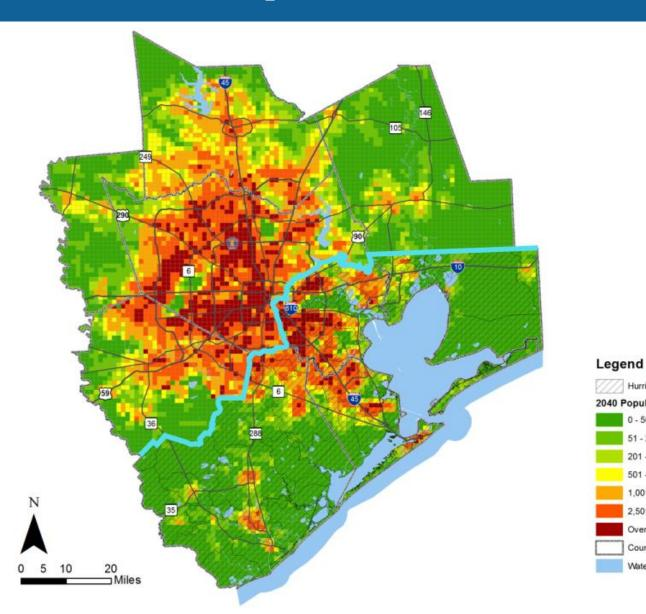
Over 5,000 Counties

Hurricane Evacuation Zones

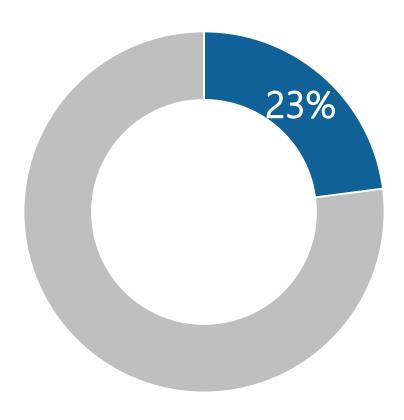
Population in Hurricane Evacuation Zone 1,650,000



2040 Population



Population in Hurricane Evacuation Zone 2,300,000



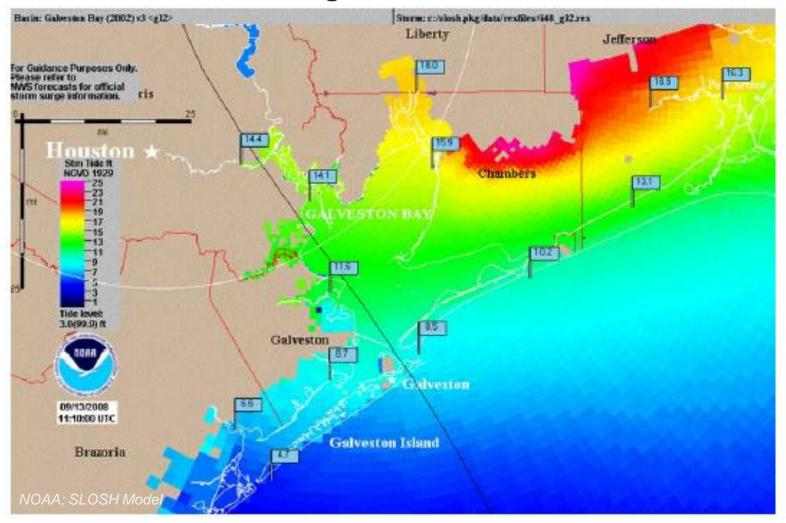
Hurricane Evacuation Zones

2040 Population

51 - 200 201 - 500 501 - 1,000 1,001 - 2,500 2,501 - 5,000 Over 5,000 Counties


Hurricane Ike, 2008

Estimated Ike Storm Surge





H-GAC Mitigation Planning



Regional Hazard Mitigation Plan

Stakeholder convening

7 counties

71 participating cities

Vulnerability analysis





852 actions

Adopt floodplain regulations

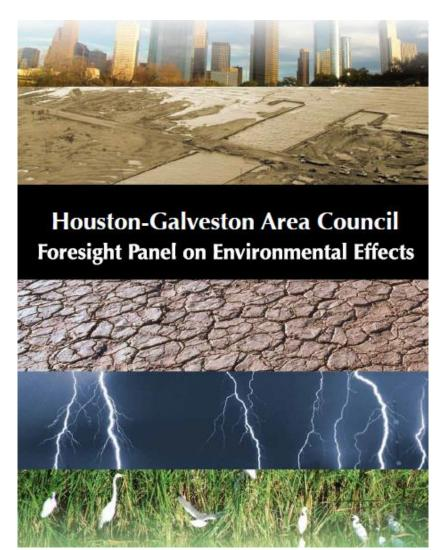
Enlarge ditches

Build early warning system

Develop a drainage master plan

Harden key infrastructure

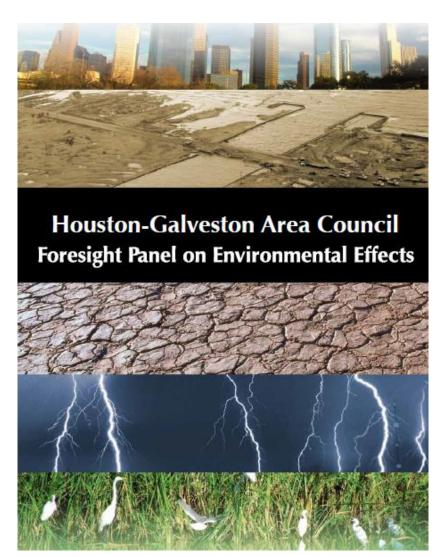
Expert panel: future climate assumptions, 25 recommendations for adaptation grouped into four key strategy areas, including:



Expert panel: future climate assumptions, 25 recommendations for adaptation grouped into four key strategy areas, including:

How we manage

Use credible climate predictions for planning/design



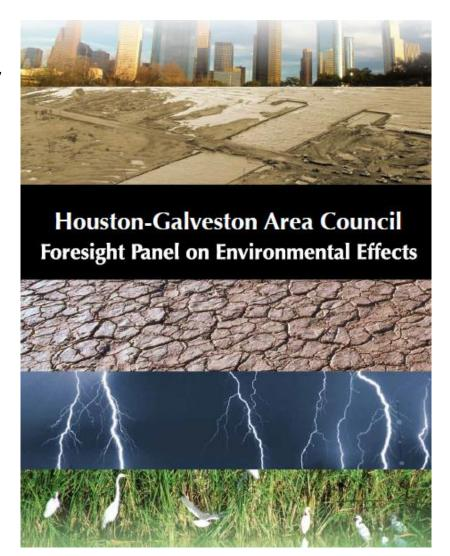
Expert panel: future climate assumptions, 25 recommendations for adaptation grouped into four key strategy areas, including:

How we manage

Use credible climate predictions for planning/design

How we grow

Avoid new developments in flood-prone areas



Expert panel: future climate assumptions, 25 recommendations for adaptation grouped into four key strategy areas, including:

How we manage

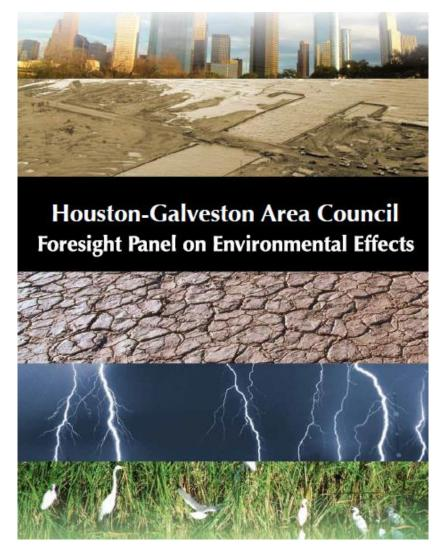
Use credible climate predictions for planning/design

How we reinvest

Longer horizons for infrastructure planning

How we grow

Avoid new developments in flood-prone areas



Expert panel: future climate assumptions, 25 recommendations for adaptation grouped into four key strategy areas, including:

How we manage

Use credible climate predictions for planning/design

How we grow

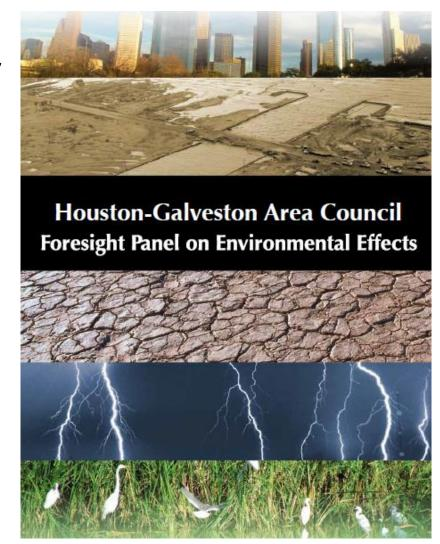
Avoid new developments in flood-prone areas

How we reinvest

Longer horizons for infrastructure planning

How we recover/reconstruct

New mechanisms for regional prioritization and funding



Regional Sustainable Development Plan

Resiliency



To be a great region in 2040, we should increase our resiliency to disaster and a changing environment.

Storm Defense Systems



Rapid Recovery Plan



Reduce Emissions



Evacuation Planning



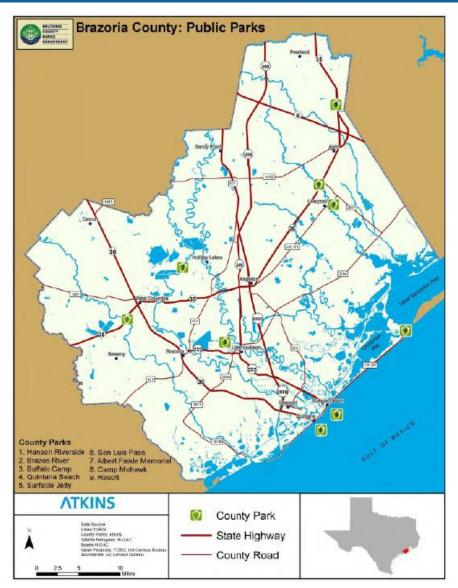
Mitigation & Adaptation

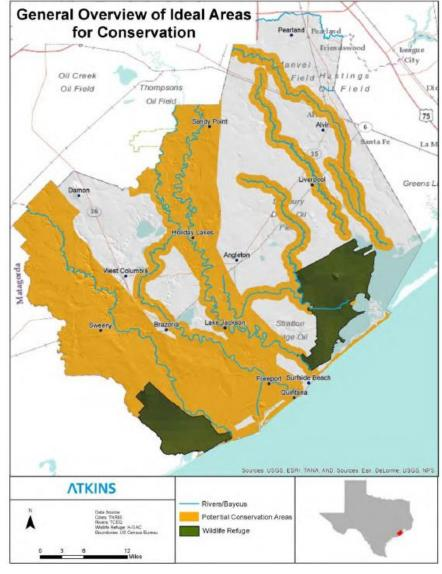


Public Awareness




Regional Sustainable Development Plan





Regional Storm Defense Proposals



Coastal Spine System



- "Ike Dike" concept, Dr. William Merrell, Texas A&M Galveston
- Expanded to adjacent coastal areas
- Structural approach to storm defense

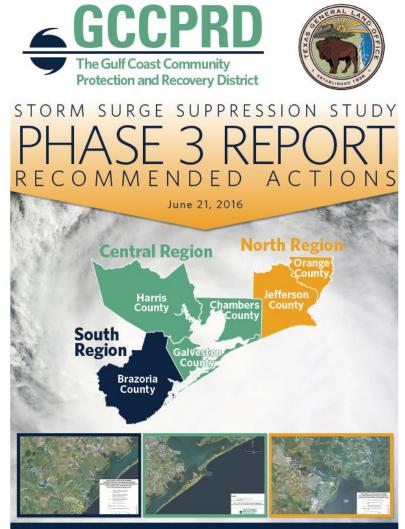
Houston-Galveston Area Protection System (H-GAPS)

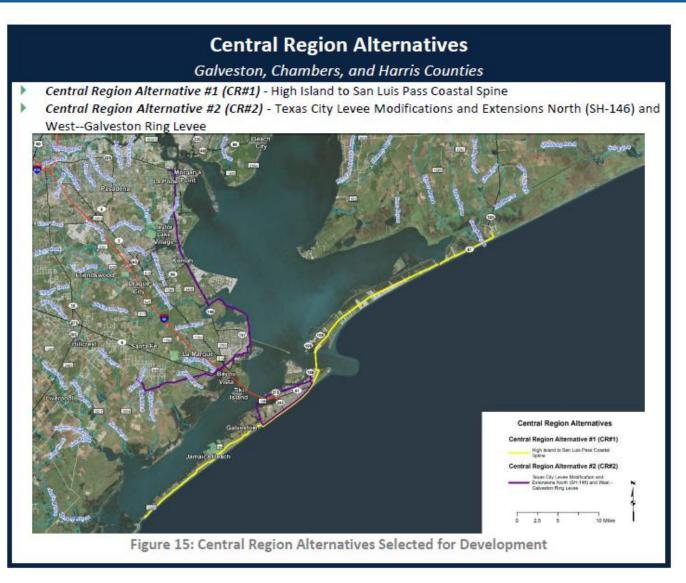





- Severe Storm
 Prediction, Education
 and Evacuation from
 Disasters (SSPEED)
 Center at Rice
 University
- Integrated structural and ecosystem services approach

Gulf Coast Community Protection & Recovery District

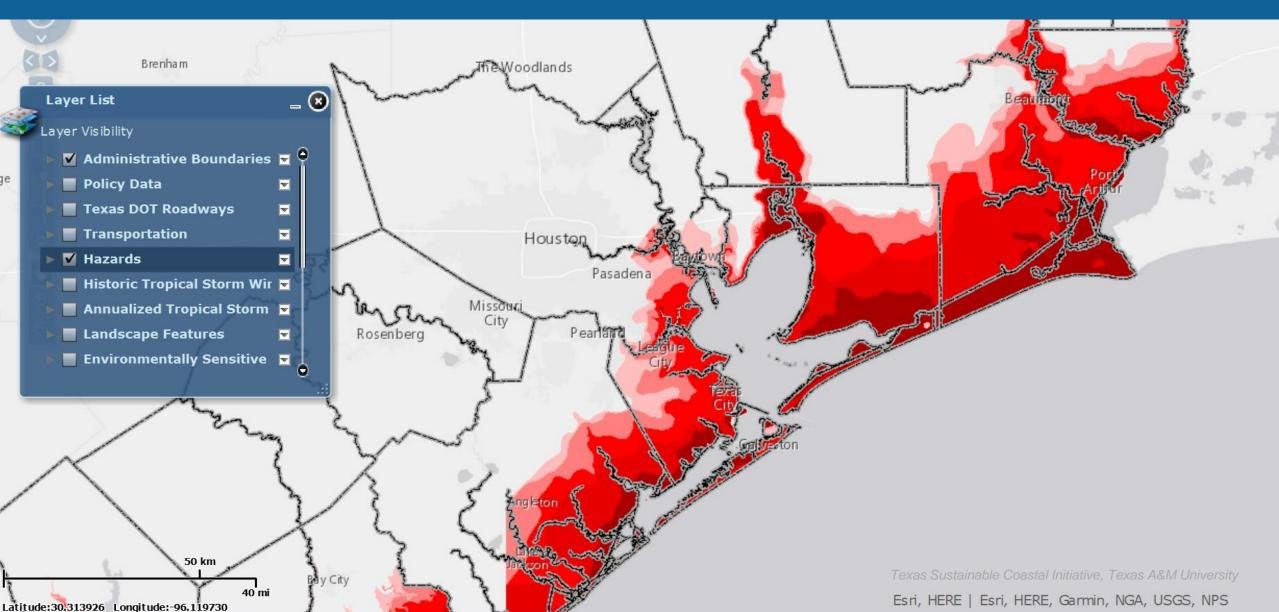




Tools for Hazard Mitigation Planning




Coastal Communities Planning Atlas



Community Health and Resource Management (CHARM) Model





Texas Coastal Watershed project, Sea Grant, AgriLife Extension

These Things Take Time



Contact/Resource Information

Jeff Taebel, FAICP 713-993-4560 | jeff.taebel@h-gac.com

Resources	Links
Houston-Galveston Area Council	h-gac.com
Regional Hazard Mitigation Plan	h-gac.com/community/community/hazard/hazard_mitigation_plan.aspx
	h-gac.com/community/environmental-stewardship/fpee
Our Great Region 2040	ourregion.org
Coastal Communities Planning Atlas	coastalatlas.arch.tamu.edu
CHARM Model	tcwp.tamu.edu/CHARM
Gulf Coast Community Protection & Recovery District	